AUGUST 15, 2017 ZONING HEARING "OTHER BUSINESS" COMMISSION DISTRICT 1

<u>ITEM 025</u>

PURPOSE

To consider amending the site plan and stipulations for Barnes Mill VDL, LLC regarding application OSC 17-02 (W&H Investments, LLC) of 2017, for property located on the west side Mount Calvary Road and on the north side of Dallas Highway in Land Lot 30 of the 19th District. (*Previously continued by the Board of Commissioners from the July 18, 2017 hearing until the August 15, 2017 hearing*)

BACKGROUND

The subject property was rezoned to R-20 OSC on March 21, 2017. The applicant has finished his engineering and needs to amend three stipulations in order to construct the subdivision. First, the applicant would need to delete stipulation #2 that required a line of sight easement from Mt. Calvary Baptist Church. According to the applicant, the church trustees have voted to deny the sight distance easement request. Second, the applicant needs to delete the second sentence of paragraph #6 regarding sight distance from their stipulation letter dated January 30, 2017 due the same reason stated above. Third, the applicant needs to modify the site plan slightly to reposition lot 37 due to the steep slopes in the area. The amount of open space has not been reduced or changed. If approved, all previous stipulations would remain in effect.

STAFF COMMENTS

Cobb DOT: Recommend restricting left turns out of the entrance on Mount Calvary Road, as reflected on the proposed site plan. Left turns in are contingent on the installation of a left turn lane. If a left turn lane cannot be added due to geometric restricts, recommend access be restricted to right in/right-out.

RECOMMENDATION

The Board of Commissioners conduct a Public Hearing and consider the proposed site plan and stipulation amendment.


ATTACHMENTS

Other Business application and stipulations.

Application for "Other Busin

Cobb County, Georgia

(Cobb County Zoning Division - 770-528-2035)



OB-025-2017

BOC Hearing Date Requested: 08/15/2017 07-18-17 j.p.p.

Applicant: Barnes Mill VDL, LLC	Phone #: 404-372-5739
(applicant's name p Address: 701 Whitlock Avenue, Suite K	
Skip Harper or Colby Henson	Address: Same as above
(representative's name, printed)	
Pla	E-Mail: skip@hseproperties.com
(representative's signature)	N. P. T. A. D. J. J. L.
Signed, sealed and delivered in present	NOTARY *
May The	My commission expires: 2-24-20
Notary Public	COUNTY GENTH
Titleholder(s): The Estate of Hazel Groperty	Phone #:
Address:	Mail:
Dululy (25)	CALON EXPIRES 4
(Property owner's signature)	A CONTRACTOR OF THE CONTRACTOR
Signed, sealed and delivered in present	Apof:
	My Compassifications: Jan 24, 202)
Notary Public	My Stapping Popules: On 70, 2021
بد / <u>ک</u> / Commission District:	el. Zoning Case: OSC 17-02
Size of property in acres: 24,99	Original Date of Hearing: 03/21/2017
Location: Mount Calvary Road and Dalla	ns Highway
(street address, if appli Land Lot(s): 328	icable; nearest intersection, etc.) District(s): 20th
Land Duta, 500	District(s): 2

State specifically the need or reason(s) for Other Business:

To amend stipulations to OSC17-02 and to consider modifications to site plan/open space.

Application for "Other Business" Cobb County, Georgia

(Cobb County Zoning Division - 770-528-2035)

JUN 1 3 2017

BOC Hearing Date Regions Co. COMM. DEV. AGENCY

BOC Hearing Date Regions Co. COMM. DEV. AGENCY

07-18-17 j.p.p.

Applicant: Barnes Mill VDL, LLC **Phone #:** 404-372-5739 (applicant's name printed) E-Mail: skip@hseproperties.com Address: 701 Whitlock Avenue, Suite K46, Marietta, GA 30064 Skip Harper or Colby Henson Address: Same as above (representative's name, printed) E-Mail: skip@hseproperties.com Signed, sealed and delivered in p My commission expires: 2/14/20Titleholder(s): Samuel A. Smith Phone #: (property owner's name printed) Address: E-Mail: Juning SHUA Signed, sealed and delivered in presence of:

Commission District: \(\frac{\dagger}{\long \long \long \long \long \cong \con

Size of property in acres: 24.99 Original Date of Hearing: 03/21/2017

Location: Mount Calvary Road and Dallas Highway

(street address, if applicable; nearest intersection, etc.)

Land Lot(s): 328 District(s): 20th

State specifically the need or reason(s) for Other Business:

To amend stipulations to OSC17-02 and to consider modifications to site plan/open space.

Application for "Other Business"

Cobb County, Georgia

(Cobb County Zoning Division – 770-528-2035)	BOC Hearing Date Requested: 07-18-17 j.p.p.
Applicant: Barnes Mill VDL, LLC	Phone #: 404-372-5739
(applicant's name printed) Address: 701 Whitlock Avenue, Suite K46, Marietta, GA	30064 E-Mail: skip@hseproperties.com
Skip Harper or Colby Henson Address: S	ame as above
(representative's name, printed) Physical Physi	E-Mail: skip@hseproperties.com
Signed, sealed and delivered in presence of .	My commission expires: $2-24-20$
Titleholder(s): The Estate of Hazel Green	Phone #:
(property owner's name p	rinted) E-Mail:
(Property owner's signature) Signed, sealed and delivered in presence of:	JUN 1 3 2017 My commission pyr POPR CO. COMM. DEV. AGENCY
Notary Public	My commission exploses CO. COMM. DEV. AGENCY
Commission District: 1 200	Zoning Case: OSC 17-02
Size of property in acres: 24.99	Original Date of Hearing: 03/21/2017
Location: Mount Calvary Road and Dallas Highway	
(street address, if applicable; nearest i Land Lot(s): 328	ntersection, etc.) District(s): 20th
State <u>specifically</u> the need or reason(s) for	Other Business:

To amend stipulations to OSC17-02 and to consider modifications to site plan/open space.

Application for "Other Business"

Cobb County, Georgia 07-18-17 j.p.p. **BOC Hearing Date Requested:** 08/15/2017 (Cobb County Zoning Division - 770-528-2035) Applicant: Barnes Mill VDL, LLC **Phone #:** 404-372-5739 (applicant's name printed) E-Mail: skip@hsepropertics.com Address: 701 Whitlock Avenue, Suite K46, Marietta, GA 30064 Address: Same as above Skip Harper or Colby Henson (representative's name, printed) E-Mail: skip@hseproperties.com Signed, sealed and delivered in presence-My commission expires: 2 - 24 - 20Titleholder(s): The Estate of Hazel Green Phone #: (property owner's name printed) Address: (Property owner's signature) Signed, sealed and delivered in presence of: COBB CO. COMM. DEV. AGENCY
My commission expires ONING DIVISION **Notary Public** Commission District: 1 Jee Zoning Case: OSC 17-02 Size of property in acres: 24.99 Original Date of Hearing: 03/21/2017 Location: Mount Calvary Road and Dallas Highway

State <u>specifically</u> the need or reason(s) for Other Business:

Land Lot(s): 328

(street address, if applicable; nearest intersection, etc.)

To amend stipulations to OSC17-02 and to consider modifications to site plan/open space.

District(s): 20th


OB-025-2017 PROPOSED STIPULATIONS to Amen L

Narrative

This application is a follow-up to OSC 17-02 to amend stipulations and slightly revise the open space area.

The first request is to remove Item #2 of the Minutes which required that a line of site easement be acquired from property owners (Mt. Calvary Baptist Church). The second request is to amend the stipulation letter from W&H Investments dated January 30, 2017 so that the second sentence of stipulation 6 regarding sight distance be deleted. We have tried diligently to acquire the easement which would provide 390 ft. of site distance to the south from the entrance; however, the Church Trustees voted to deny our request. We currently have 390+ ft. of sight distance toward the north and 340 ft. of site distance toward the south. With this condition, DOT's recommendation is to allow entry from either direction, but to limit the exit movement to right only. We are agreeable to DOT's recommendation.

The third request is to change the configuration of the open space area in the northeast section of the property. The amount of open space is not changed. This purpose of this change is to redesign the first road to the right so that the former lot 37 (which has a steep gradient) be included in the open space area.




OB-025-2017 PROPOSED SITEPLAN JJEWIA (MT. CALVARY ROAD SUBDIVISION TSIG HT05 ,828, TOJ GNAJ HARMONY VDL, LLC OS) - PASSIVE PARK/OPEN SPACE PROP. LOTS: 42 PROP. DENSITY: 1.76 UNITS/ACRE ZONING: R-20 OSC (CASE # OB-17-02) MIN. LOT SIZE: 10,000 SF MATCH LINE SEE SHEET C201 COBB CO. COMM. DEV. AGENCY ZONING DIVISION (R) 150 JUN 1 3 2017 (8) الباليا کے **3** (3) (R) 0 9 **⊙**; <u>ور</u> 0 0 0 (S) HATURAL UNBANED TRAE (11) SEE SHEET C201 SH ISO DALLAS HIGHWAY RAW VARIES **1**

OB-025-2017 PROPOSED ATWELL NT. CALVARY ROAD SUBDIVISION TSIG HT05,85E TOJ GNAJ HARMONY VDL, LLC PROP. LOTS: 42 PROP. DENSTY: 1.76 UNITS/ACRE ZONING: R-20 OSC (CASE # OB-17-02) MIN. LOT SIZE: 10,000 SF NO STREET PARKING HAS BEEN APPROVED FOR THIS DEVELOPMENT. OS) - PASSIVE PARK/OPEN SPACE OVERALL SITE AREA: 24.99 AC OISTUNEED PREN, 218.5 AC LAND DEDICATED TO RAW 0.29 AC NET SITE AREA: 24.70 AC OPEN SPACE AREA: 9.27 AC OPEN SPACE AREA: 9.27 AC STTE LEGEND Alignments Curve Table Corre F Radia, length Coard Diversion States 125.00 52.40 NI' rad' 65.89 W 0 C C 2000 52.40 NI' rad' 65.89 W 0 C C 2000 18.55 NBF 12.58.57 W 1 C 2000 18.55 NBF 12.58.57 W 1 C 215.00 347.59 NBF 52.18.17 W 11 MATCH LINE
SEE SHEET C200 161.357 SQFFF 3.70 ACRES (2) KATURAL UNIVANED TRAIL COBB CO. COMM. DEV. AGENCY ZONING DIVISION ريي JUN 1 3 2017 டு **(E)** ھے (3) (8) (3) (8) (2) MARS MACY STORMOUSE SESS BOOK / PAGE **R** (8) (S) 100 E 78 200 A MATERIAL WAY Second (F) (a) (E) (S) 8 (B) (R) \$100 HD THE BOAY HOW YOU WAS TO STATE OF THE STATE O (5) PARTONIA TO (3) (2) (I) (a) SS ACRES (a) (2) (3) 2000 Comment American 0# (3) 3 (S) MATCH LINE SE 130 DALLAS HIGHWAY RAW VARIES $\Theta | \Theta$

MINUTES OF ZONING HEARING COBB COUNTY BOARD OF COMMISSIONERS MARCH 21, 2017 PAGE 10

OTHER BUSINESS (CONT.)





- 4. Applicant agrees to maintain landscaping at the main entrance on Powers Ferry Road
- 5. If Applicant intends to utilize 12 parking spaces, then prior to issuance of the land disturbance permit, the Applicant shall provide to the County Attorney the necessary documents to demonstrate that the parking requirements have been met by having an approved parking/sharing plan; if Applicant decides not to utilize said parking spaces, then a parking plan showing that the required parking has been met to be presented to the District Commissioner
- 6. Water and Sewer Division comments and recommendations
- 7. Stormwater Management Division comments and recommendations
- 8. Department of Transportation comments and recommendations
- 9. All previous stipulations and conditions, not otherwise in conflict, to remain in effect

VOTE: ADOPTED 4-0, Cupid absent

OPEN SPACE COMMUNITY

OSC 17-02 To consider approval of an R-20 Open Space Community Overlay application for W&H Investments, LLC, regarding Application OSC 17-02 filed December 6, 2016, for property located on the west side of Mount Calvary Road, north of Dallas Highway in Land Lot 328 of the 20th District and Land Lot 30 of the 19th District. (Previously continued by Staff from the February 7, 2017 Planning Commission hearing until the March 7, 2017 Planning Commission hearing)

Mr. Phil Westbrook, Planner III, Community Development, presented information regarding OSC 17-02. The public hearing was opened and Mr. Skip Harper, Mr. Matt Gedney, and Mr. Steve Sitzen addressed the Board. Following presentation and discussion, the following motion was made:

MOTION: Motion by Weatherford, second by Birrell, to <u>approve</u> OSC 17-02 to the **R-20** OSC zoning category, subject to:

- 1. Letter of agreeable conditions from Mr. Skip Harper dated January 30, 2017 (attached and made a part of these minutes)
- 2. Line of site easement must be acquired and is required from the property owners; Applicant to meet all Department of Transportation stipulations; and where necessary or feasible, addition of safety calming devices

MINUTES OF ZONING HEARING COBB COUNTY BOARD OF COMMISSIONERS MARCH 21, 2017 PAGE 11

OPEN SPACE COMMUNITY (CONT.)

OSC 17-02 (CONT.)

- 3. Any and all modifications to be approved by District Commissioner or staff designee
- 4. Planning Division comments and recommendations, not otherwise in conflict
- 5. Water and Sewer Division comments and recommendations, not otherwise in conflict
- 6. Stormwater Management comments and recommendations, not otherwise in conflict
- 7. Department of Transportation comments and recommendations, not otherwise in conflict

VOTE: ADOPTED 4-0, Cupid absent

ADJOURNMENT

The meeting was adjourned at 1:16 p.m.

Lori Barton, Deputy County Clerk

Board of Commissioners

Min. Bk. 81 Doc. Type 1	Petition	No.	0SC-17-0	2
Meeting Date	3-21-17			

W&H Investments, LLC 701 Whitlock Ave. Suite K-46 Marietta, GA 30064

January 30, 2017

Mr. John Pederson Cobb County Community Development 1150 Powder Springs Road Marietta, GA 30064

Re: Application for "Other Business" for an Open Space Community Overlay – R-20 OSC (the "Application") on 24.99 acres located at the northwest intersection of Dallas Highway and Mt. Calvary Road in Land Lot 328 of the 20th District, 2nd Section, Cobb County, GA (the "Property") Case # OB-17-02

Dear John:

I am the Managing Member of the Applicant and am authorized by Applicant and Titleholders to negotiate the terms of the referenced Case. During the pendency of this Application, we have met with staff, our planning commissioner, and interested community members and presented our site plan and exchanged comments and concerns. After considering our discussions, I would like to offer this letter of agreeable stipulations should the Application be approved. The stipulations enumerated herein shall replace and supersede in full any prior stipulations which are currently in place on the Property.

- 1. The community shall consist of 42 single family detached lots on 24.99 +/acres (a density of 1.76 +/- units per acre), in accordance with that certain site
 plan prepared by Land Systems, LLC and dated January 24, 2017 (the "Site
 Plan") enclosed herewith. Applicant hereby amends its Application to
 include said revised Site Plan. The Site Plan shall provide 9+/- acres of Open
 Space. The minimum lot size shall be 10,000 sq. ft. The neighborhood will
 be an active adult neighborhood, marketed to residents aged 55 and older
 (with exceptions as mandated by HUD regulations). Amenities will consist of
 a clubhouse with general purpose and exercise rooms. An activity lawn and
 20 space parking lot will be located beside the clubhouse with potentially a
 croquet court or putting green.
- 2. The entrance signage shall be ground based, constructed of brick and natural stone and shall be professionally designed, landscaped and maintained.

Petition No	08C-17-02
Meeting Date	3-21-17
Continued	

- 3. Utilities shall be underground and shall include environmentally sensitive street lighting.
- 4. A mandatory homeowners association shall be established which shall be responsible for the landscape maintenance of all common areas and individual lots. A declaration of covenants, conditions and restrictions affecting the Property shall be enacted and recorded in the real estate records of the Cobb County Superior Court. Prior to the issuance of a final plat, a Conservation Easement shall be recorded in the mandatory subdivision covenants and with Cobb Superior Court to protect the Open Space from development in perpetuity.
- 5. The storm water management retention ponds shall be installed in the approximate area depicted on the Site Plan and shall be fenced and landscaped for visual screening. Applicant agrees to comply with Cobb County Stormwater Management requirements related to this Case.
- 6. Applicant agrees to the construction of a deceleration lane and a left turn lane on Mt. Calvary Road, donation of. of right of way on Mt. Calvary Road. Sight distance of 390 feet shall be provided. Turning movements at the entrance shall be either way in, and right out only. The streets interior to the project shall be public. Applicant agrees to comply with Cobb County DOT comments related to this Case.
- 7. The architecture of the homes to be constructed shall be traditional in style and the exterior materials shall consist of combinations of brick, stone, hardi-plank lap siding, cedar shake, and cement based board and batten. A brick water table shall extend around the sides of the homes. The homes shall have a minimum of (2400) square footage of heated area, a two car garage, and will be spaced with 20 ft. of separation. This provision shall mitigate any requirement to install additional guest parking in the community above the 20 space guest parking lot located adjacent to the clubhouse. Prices are projected to range from \$350,000 to \$450,000. A restriction shall be included in the Covenants that garages must be used exclusively for the parking of motor vehicles, and shall also require that two (2) cars must be parked in the garage before a third can be parked in the driveway.
- 8. The setbacks shall be (20) ft. front, (20) ft. rear, and (10) ft. side.
- 9. All yards will be sodded, irrigated and professionally landscaped.
- 10. The Property shall comply with all Cobb County development standards and ordinances related to project improvements, Fire Department comments, and Water and Sewer comments.

Petition No. OSC -17-02

Meeting Date 3-21-17

Continued

- 11. Minor modifications to the Site Plan may be approved by the District Commissioner during Plan Review.
- 12. An archeological field survey shall be performed by a cultural resource professional prior to Plan Review.
- 13. The proposed trail network, excluding sidewalks within Right of Way, shall be porous. Developer shall install a split rail fence to the rear of the lots that are adjacent to Open Space. Developer shall install a six foot high wooden privacy fence behind lots 28 36 on the common property line of the Open Space and the property of David Halford. The Site Plan shall provide easements for water and electrical service to the property currently owned by David Halford. In the event that Applicant is successful in acquiring the Property, it shall deed, for free, a parcel of land 10 ft. X 330 ft. along the northeast corner of the Property beginning at the Mt. Calvary Road right of way westward to the property currently owned by David Halford.

I believe that the proposed development as stipulated above is an appropriate use of the Property and will be an asset to the community in general. I respectfully request your support of the Application. Please let me know if you have any questions or concerns.

Sincerely,

Skip Harper

Managing Member

Enclosure

Mr. Bob Weatherford, Cobb County District Commissioner

Mr. Skip Gunter, Cobb County District Planning Commissioner

